

Introduction

SeaDataCloud - Kickoff Meeting - Riga (Latvia), 30th November 2016

Simon Jirka, jirka@52north.org 52°North GmbH



- Private company based in Münster (Germany)
- Non-profit organisation
- Principle partners











- Mission
 - Bridging between research and practical application
 - Bring together partners from research, industry and application domains
- Activities
 - Research and development
 - Consulting
 - Software development
- Staff: ca. 15
- Founded as a company in 2006
- All software developed within the research projects is published under open source licenses



Topics

- Sensor Web (Enablement)
- Web-based Geo-Processing (WPS)
- Geostatistics (wps4R, sos4R, sensorweb4R)
- Citizen Science
- •

Domains

- Marine
- Air Quality
- Hydrology
- Traffic



- Current Research Projects
 - NeXOS (FP7)
 - FixO3 (FP7)
 - ODIP 2 (H2020)
 - BRIDGES (H2020)
 - ConnectinGEO (H2020)
 - WaterInnEU (H2020)
 - TaMIS (BMBF)
 - COLABIS (BMBF)
 - GLUES (BMBF)

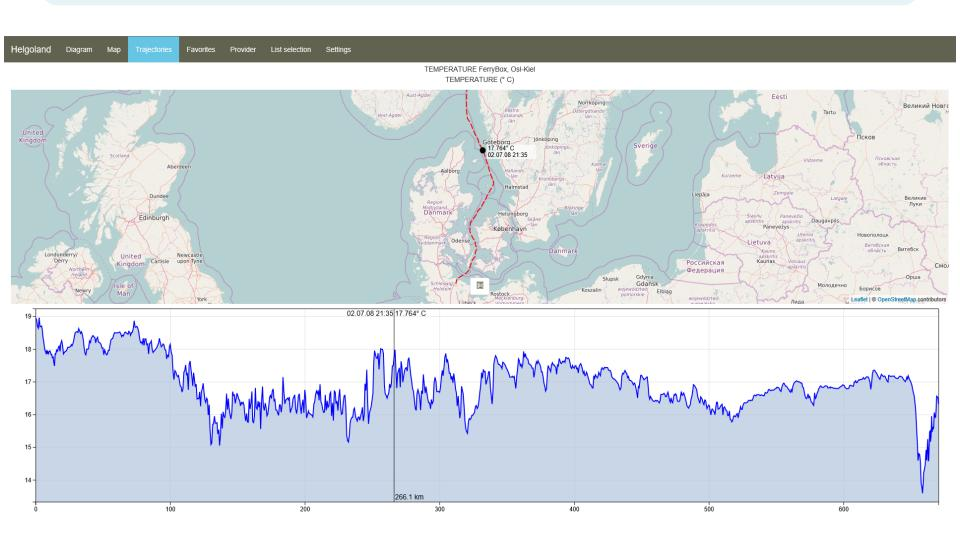
Role in the Project



- Work Package Involvement
 - WP 2: 1 PM (project network activities)
 - WP 4: 0.5 PM (submission of standards and best practices to ISO, OGC, W3C, INSPIRE)
 - WP 8: 1 PM (governance of standards and development of common services)
 - WP 9: 6 PM (integrated online services for ingesting autonomous observatory data)
 - WP 10: 4 PM (development of SOS viewing services for operational data streams)

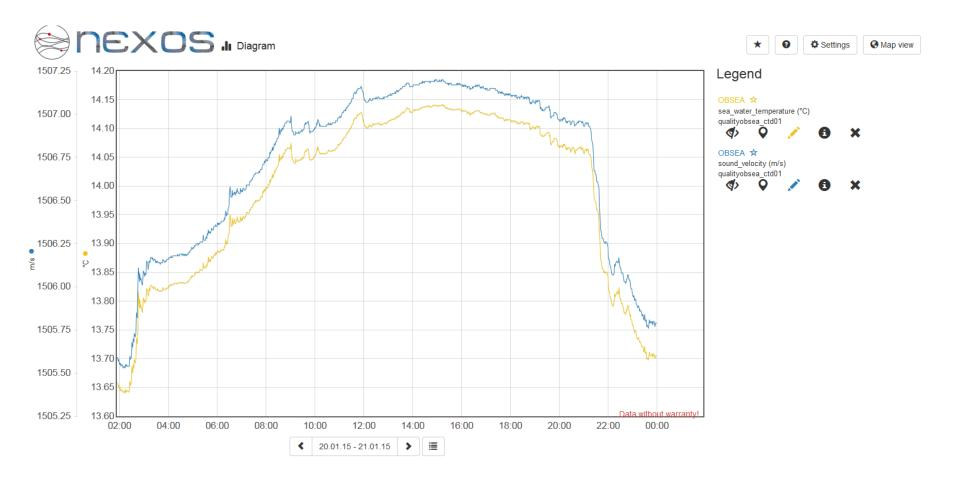
Helgoland





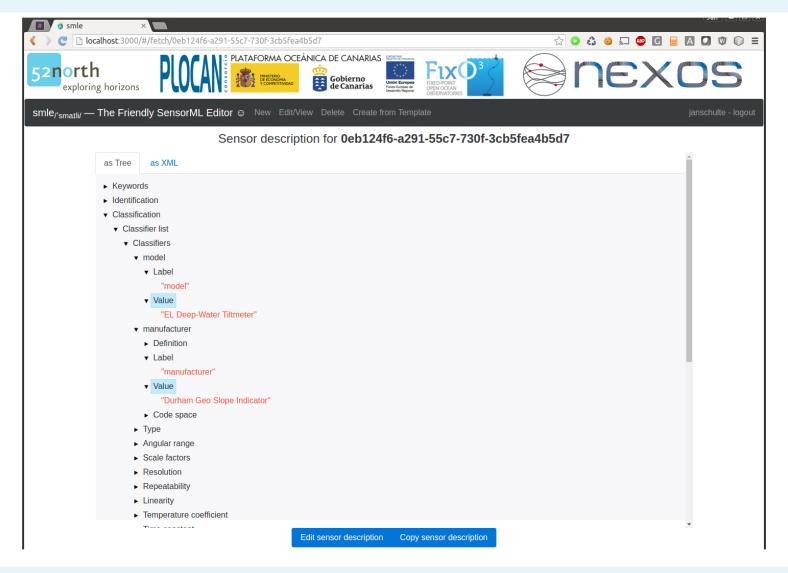
Helgoland





smle







Thank you very much for your attention!

jirka@52north.org

http://52north.org